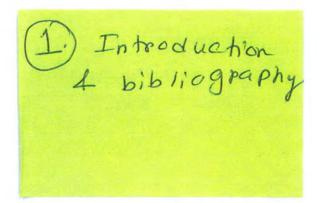
## Central Gold-Fields Shire (Former city of Maryborough)

## Maryborough

# Heritage Study 1992

## BOOKI-Introduction and Bibliography



M A R Y B Ο R OU G Η

INTRODUCTION AND BIBLIOGRAPHY

#### **HERITAGE STUDY**

#### <u>BOOK 1</u>

#### **INTRODUCTION AND BIBLIOGRAPHY**

MARYBOROUGH HERITAGE STUDY

5 7

#### EDUCATION

	Date	<u>Recomm-</u> Page endation
159 High Street Maryborough City Library, Originally Maryborough Free Library and Reading Room, S.W. cnr. Tuaggra Street.	1880 1897-1898	R.N.E. L.P.P. Cons. Area: High St Nolan St.
21 Kars Street Former Brigidine Convent, Now Christian Community Colle S.E. cnr. Burke Street.	1903-1904 ge,	L.P.P. Cons. Area: Mary- borough West
5 Neill Street Duochromatic face brick residence.	1903-4	L.P.P. Cons. Area: Mary- borough West
10 Nightingale Street Weatherboard house, Originally Joyce Private School.	1883	L.P.P. Cons. Area: Mary- borough West

City of Maryborough Heritage Study

N.

#### RELIGION

	` <u>Date</u>	<u>Recomm-</u> endation	Page	
Argyle Road Former Primitive Methodist Church, Later Methodist Church, Now Uniting Church.	1876	L.P.P. Cons. Area: Mary- borough East		
21 Kars Street Former Brigidine Convent, Now Christian Community Coll S.E. cnr. Burke Street.	1903-1904 ege,	L.P.P. Cons. Area: Mary- borough West		

#### GOLD DISCOVERIES

#### Page 1 of 1

٠

Date Recomm- Page endation

Gladstone Street Dam 1870s 1880s or 1890s 1900s or 1910s 1920s-1930s 1940s/1950s 1960s/1970s Ξ.

## EXPLORATION AND PASTORAL SETTLEMENT

#### Page 1 of 1

	*	Date	<u>Recomm-</u> endation	Page
Kennedy Street Road Reserve Simson Memorial Cairn		1939	L.P.P.	
3 Palmerston Street 2) Rear slab hut from Plaistow pastoral run.		1844	R.N.E. L.P.P. Cons. Area: Mary- borough West	

.

#### GOLD DISCOVERIES

	<u>Date</u>	<u>Recomm-</u> endation	<u>Page</u>
Blutchers Reef Road Mining remains.	19th century?, early 20th century	L.P.P.	
On either side of Fink Street and extending to the north (airport) side of Leviathan Road Maryborough Shire of Tullaroop	19th (and 20th?) century	L.P.P.	
Gladstone Street Dam	1870s 1880s or 1890s 1900s or 1910s 1920s-1930s 1940s/1950s 1960s/1970s	æ	
Graves Track 1) Golden Point gold mining, 2) Eucalyptus distilling and 3) Rice stone house remains, South-west of Maryborough. Shire of Tullaroop	1) late 19th/ early/mid 20th century 2) 1933?	L.P.P.	
Graves Track Golden Point Eucalyptus distillery and gold mining site, South-east of Maryborough.	19th century	L.P.P.	
Off Johnson Street Cyanide vats.	Early 20th century?	L.P.P.	

#### HEALTH

#### Page 1 of 1

Date

<u>Recomm-</u> <u>Page</u> <u>endation</u> X

87 Gillies Street Former Amherst Hospital building.

.

Moved here. L.P.P.

City of Maryborough Heritage Study

#### SPORT AND RECREATION

#### Page 1 of 1

	Date	<u>Recomm-</u> Page endation
155 High Street Flagstaff Hotel	1880s or 1890s	
56? Nolan Street Former cinema - Paramount Theatre.	1926	L.P.P. Cons. Area: High St Nolan St.
Park Road Grandstand, Prince's Park.	1895	H.B.R. R.N.E. L.P.P.
Park Road Band Rotunda, Prince's Park.	1905	R.N.E. L.P.P. Cons. Area: Princes Park
Park Road	1950s/1960s	L.P.P.

Maryborough Drive-in Cinema

## LOCAL GOVERNMENT AND GROWTH OF THE TOWN

	<u>Date</u>	<u>Recomm-</u> endation	<u>Page</u>
1 Newton Street Weatherboard residence.	1896		
<pre>3 Palmerston Street 4) Front cast iron lamppost.</pre>	19th century cast.	R.N.E. L.P.P. Cons. Area: Mary- borough West	
Park Road Grandstand, Prince's Park.	1895	H.B.R. R.N.E. L.P.P.	
Park Road Band Rotunda, Prince's Park.	1905	R.N.E. L.P.P. Cons. Area: Princes Park	
Talbot Road Evansford Reservoir and cast iron supply main to the service basin/settling pond, East of Evansford.	1882	L.P.P.	
Bluestone lined water channel serving former Carisbrook water supply dam. (Carisbrook)	19th century?	L.P.P.	

## LOCAL INDUSTRIES

	<u>Date</u>	<u>Recomm-</u> endation	<u>Page</u>
Alma Street Corrugated iron building.	1900s or 1910s 1920s-1930s	С	
Blutchers Reef Road Mining remains.	19th century?, early 20th century	L.P.P.	
S.E. cnr. Burns and Christian Streets, Face brick factory.	1920s/1930s/ 1940s/1950s/ 1960s	С	
60 Clarendon Street Concrete block commercial premises.	1920s/1930s/ 1940s/1950s	С	
N.W. cnr. Phelans Road and Gladstone Street. Farm outbuildings.	1880s or 1890s 1900s or 1910s 1920s or 1930s 1940s/1950s/ 1960s	C	
Gladstone Street Dam	1870s 1880s or 1890s 1900s or 1910s 1920s-1930s 1940s/1950s 1960s/1970s	С	
Graves Track 1) Golden Point gold mining, 2) Eucalyptus distilling and 3) Rice stone house remains, South-west of Maryborough, Shire of Tullaroop. (Gold Mining, Eucalyptus Disti	1) late 19th early/mid 20th century 2) 1944 lling)	L.P.P.	
3 Havelock Street Rendered brick commercial premises.	1920s-1930s 1940s/1950s	С	
79 High Street Electrical generator - orignally in Maryborough Knitting Mill, Now in the Museum.	c.1920s	L.P.P.	

## LOCAL INDUSTRIES

#### Page 2 of 2

	Date	<u>Recomm-</u> endation	Page
2.01	c.1920s	L.P.P.	

ĩ,

79 High Street Electrical generator orignally in Maryborough Knitting Mill, Now in the Museum.

г., ,

#### SOCIO-ECONOMIC MIX IN THE TOWN

	Date	<u>Recomm-</u> Page endation
30 Alma Street Weatherboard House	1936	C
Alma Street Small one room face brick shop.	1950s/1960s	C
34 Barkly Street Face brick residence.	1864	L.P.P. Cons. Area: Barkly St Inkerman St.
85 Burke Street Weatherboard residence.	c.1890/1900	С
6 Burns Street Earth? house.	Early 20th century	С
28 Burns Street Weatherboard residence.	1900s or 1910s	С
36 Burns Street Weatherboard house.	1900s 1910s	С
l Cadle Street Face brick house.	1880s/1890s/ 1900s/1910s	С
Cemetery Road Maryborough Cemetery	1859	H.B.R. R.N.E. L.P.P.
109 Clarendon Street Facing Wills Street Corrugated iron garage.	1920s-1930s 1940s/1950s	С
11 Derby Road Weatherboard residence.	1900s/1910s	L.P.P.
14 Dundas Road Weatherboard house.	1880s/1890s/ 1900s/1910s	С
31 Dundas Road Sandstone house.	1881	L.P.P.

÷ .

, X

## NOTABLE MEN AND WOMEN

## Page 1 of 2

		` <u>Date</u>	<u>Recomm-</u> endation	<u>Page</u>
Ce Ma	emetery Road Aryborough Cemetery	1859	H.B.R. R.N.E. L.P.P.	
34 Fa	Barkly Street ce brick residence.	1864	L.P.P. Cons. Area: Barkly St Inkerman St.	
Is	ndas Road abella Warton Place original building - origir the Ladies Benevolent Soci tween Gladstone and Hope S	iety.	L.P.P.	
Kei Sir	nnedy Street Road Reserve nson Memorial Cairn	1939	L.P.P.	
Duc Y	Neill Street ochromatic face brick residence. a Gerche)	1903-4	L.P.P. Cons. Area: Mary- borough West	
	lewton Street therboard residence.	1896		
Wea Ori	Nightingale Street therboard house, ginally Joyce Private chool.	1883	L.P.P. Cons. Area: Mary- borough West	
2)	almerston Street Rear slab hut from laistow pastoral run.	1844	R.N.E. L.P.P. Cons. Area: Mary- borough West	

Road

City of Maryborough Heritage Study

. N

#### NOTABLE MEN AND WOMEN

#### Page 2 of 2

3-5 Park Road Face brick house.	<u>Date</u> 1887/1888	Recomm- Page endation L.P.P. Cons. Area: Park
7 Park Road Lorraine, Weatherboard house.	1888	L.P.P. Cons. Area: Park Road
21 Park Road Duochromatic face brick residence.	1890	L.P.P. Cons. Area: Park Road
25-27 Park Road Polychromatic face brick residence - Hadenham.	1902	H.B.R. R.N.E. L.P.P. Cons. Area: Park Road
Park Road Grandstand, Prince's Park.	1895	H.B.R. R.N.E. L.P.P.
Park Road Band Rotunda, Prince's Park. (H.N. Phillips)	1905	R.N.E. L.P.P. Cons. Area: Princes Park

X

#### PRIVATE BUILDING - EDWARDIAN

		<u>Date</u>	<u>Recomm-</u> endation	Page
	lbert Street nerboard House	1900s or 1910s	С	
	bert Street merboard House	1900s or 1910s	С	
Weath	bert Street nerboard house and nr outbuilding.	1900s or 1910s	С	÷
6 Arg Weath	yyle Road Herboard house.	1900s or 1910s	С	
	gyle Raod erboard house.	1900s or 1910s	С	
Weath	e Road erboard house, of Cemetery Road.	1900s or 1910s	C	
l Bar Weath	kly Street erboard house.	1900s or 1910s	С	
	rkly Street erboard house.	1900s or 1910s	С	
8 Bro Weath	ugham Street erboard house - Hollie.	1900s or 1910s	С	
	rke Street erboard house.	1902	С	
	rke Street erboard house.	1900s? 1920s-1930s	С	
	rke Street erboard house.	1905	С	
	rke Street erboard house.	1908	С	
	rns Street erboard residence.	1900s or 1910s	С	
	rns Street erboard house.	1900s or 1910s	С	

i

## PRIVATE BUILDING - EDWARDIAN

## Page 2 of 7

	Date	<u>Recomm-</u> Page endation
90 Burns Street Weatherboard house.	1900s or 1910s	С
106 Burns Street Montana	1900s or 1910s	С
l Cadle Street Face brick house.	1880s/1890s/ 1900s/1910s	С
9 Christian Street Weatherboard house.	1900s or 1910s	С
3 Clarendon Street Weatherboard house.	1900s or 1910s	С
7 Clarendon Street Weatherboard house and Canary Island palm tree.	1907, 1980s north side	С
ll Derby Road Weatherboard residence.	1900s/1910s	L.P.P.
40 Gearing Street Weatherboard house.	1900s or 1910s	С
86 Gillies Street Weatherboard house.	1900s or 1910s	C
135 Gillies Street Weatherboard house.	1900s or 1910s	С
37 Goldsmith Street Weatherboard house.	1900s or 1910s	С
190-192 High Street Two single storey face brick shops.	1900s or 1910s	C.A.
3 Higham Street Weatherboard house.	1912?	С
5 Higham Street Weatherboard house.	1902?	С

City of Maryborough Heritage Study

:

## PRIVATE BUILDING - EDWARDIAN

## Page 3 of 7

À

	<u>Date</u>	<u>Recomm-</u> endation	<u>Page</u>
46 High Street Weatherboard house.	1904	L.P.P. Cons. Area: Mary- borough West	
21 Higham Street Weatherboard cottage and picket fence.	1900s or 1910s	L.P.P.	
20 Holyrood Street Weatherboard house.	c.1890/1900	С	
45 Holyrood Street Weatherboard house.	1908	С	
3 Inkerman Street Weatherboard cottage and picket fence.	1905?	С	
5 Inkerman Street Weatherboard house.	1907?	С	
9 Inkerman Street . Weatherboard house.	1910?	С	
28 Inkerman Street Weatherboard house - Kentville.	1900s or 1910s	С	
32 Inkerman Street Weatherboard house.	1900s or 1910s	С	
75 Inkerman Street Weatherboard house.	c.1900	С	
90 Inkerman Street Weatherboard house.	1901?	С	
92 Inkerman Street Weatherboard house.	1900s or 1910s	С	
102 Inkerman Street Weatherboard residence.	1900s or 1910s	С	

- ·

#### PRIVATE BUILDING - EDWARDIAN

## Page 4 of 7

	Date	<u>Recomm-</u> endation	Page
2 Kars Street Weatherboard house.	1900s or 1910s	С	
11 Kars Street Weatherboard house.	18907?	С	
12 Logan Street Weatherboard house.	1900s or 1910s	С	
7 Lowenstein Street Weatherboard house.	c.1890/1900s	L.P.P. Cons. Area: Mary- borough East	
10 Majorca Road	1900s or 1910s	С	
56 Majorca Road Face brick residence.	1900s?-1897?	L.P.P.	
102 Majorca Road Weatherboard house.	1900s or 1910s	С	
6 Mariners Reef Road Weatherboard house.	1900s or 1910s	С	
16 Mariners Reef Road Weatherboard house.	1903?	С	
15 McKean Street Weatherboard house.	1900s or 1910s	С	
5 Neill Street Duochromatic face brick residence.	1903-4	L.P.P. Cons. Area: Mary- borough West	
28 Napier Street Weatherboard house.	1900s or 1910s	С	
32 Napier Street Weatherboard house.	1900s or 1910s	С	

City of Maryborough Heritage Study

:

#### PRIVATE BUILDING - EDWARDIAN

#### Page 5 of 7

	Date	<u>Recomm-</u> <u>Page</u> endation
62 Napier Street Weatherboard residence.	1895?	C.A.
64 Napier Street Weatherboard house.	1901?	С.А.
9 Newton Street Weatherboard house.	1900s or 1910s	С
43 Newton Street Weatherboard house.	1900s or 1910s	С
32 Nolan Street Weatherboard house.	1900s or 1910s	С
26 Outtrim Street Weatherboard residence.	1880s or 1890s 1900s or 1910s	С
Outtrim Street Weatherboard house.	1900s or 1910s	С
56 Palmerston Street Weatherboard residence.	1900s or 1910s	С
N.W. cnr. Wills and 65 Palmerston Streets Weatherboard house and picket fence.	1915?	С
25-27 Park Road Polychromatic face brick residence - Hadenham.	1902	H.B.R. R.N.E. L.P.P. Cons. Area: Park Road
29 Park Road Weatherboard residence.	1895/1896	R.N.E. L.P.P. Cons. Area: Park Road

i,

## PRIVATE BUILDING - EDWARDIAN

#### Page 6 of 7

	Date	<u>Recomm-</u> endation	<u>Page</u>
33 Park Road Weatherboard residence.	1891	L.P.P. Cons. Area: Park Road	
35 Park Road Weatherboard residence.	1900/1901	L.P.P. Cons. Area: Park Road	
53 Park Road Weatherboard house.	1900s or 1910s	C.A.	
56 Park Road Weatherboard house.	1905	C.A.	
69 Park Road Weatherboard house.	1900s or 1910s	С	
3 Peel Street Weatherboard house.	1915?	C.A.	
14 Raglan Street Weatherboard house and brick front fence.	1915?	С	
159 Railway Street Weatherboard house.	1900s or 1910s	С	
164 Railway Street Weatherboard house.	1904?	С	
184 Railway Street Weatherboard house.	1900s or 1910s	C	
238 Railway Street Weatherboard residence.	1900s or 1910s 1920s-1930s	С	
260 Railway Street S.E. cnr. Taylor Street Weatherboard house.	1905?	С	
24 Sutton Street Weatherboard house.	1903?	С	

1

#### PRIVATE BUILDING - EDWARDIAN

## Page 7 of 7

	Date	<u>Recomm-</u> <u>Page</u> endation
26 Sutton Street Weatherboard house.	1903?	C
End Trafalgar Street Weatherboard house.	1900s or 1910s	C
1 Tuaggra Street Weatherboard house.	1900s or 1910s	С
55 Victoria Street Weatherboard house.	1900s/1910s	L.P.P. Cons. Area: Mary- borough West
S.W. cnr. Wills and 107 Clarendon Street Weatherboard house.	1900s or 1910s	C
17 Wills Street Weatherboard house.	1905?	С
22 Wills Street Weatherboard house.	1905?	С

A

## PRIVATE BUILDING - EDWARDIAN/INTER-WAR YEARS

	<u>Date</u>	<u>Recomm-</u> endation	<u>Page</u>	
5 Albert Street Weatherboard House	1900s or 1910s 1920s-1930s	С		
84 Alma Street Corrugated iron building.	early 20th century	С		
93 Alma Street Corrugated iron building - Whittle.	1900s or 1910s 1920s-1930s	C.A.		
6 Burns Street Earth? house.	Early 20th century	С		
8 Christian Street A.C. sheet house.	1910s/1920s	С.		
21 Clarendon Street Weatherboard house.	1910s/1920s	С		
38 Inkerman Street Face brick house.	c.1920	С		
34 Napier Street Outbuildings	c.1925?	С		
31 Victoria Street Weatherboard house.	1920?	С		

#### PRIVATE BUILDING - EDWARDIAN, INTER-WAR YEARS, POST WORLD WAR TWO

	Date	<u>Recomm-</u> endation	<u>Page</u>
12A Tuaggra Street Weatherboard shop.	1900s or 1910s 1920s-1930s 1940s/1950s	С	

1

## PRIVATE BUILDING - INTER-WAR YEARS

	Date	<u>Recomm-</u> Page endation	
30 Alma Street Weatherboard House	1936	С	
52 Alma Street Asbestos cement sheet clad house.	1937	С	
72? Alma Street Commercial premises - W.H. Ying building.	c.1930	C	
23 Barkly Street Face brick house and front fence.	1932/1933	С	
27 Barkly Street Face brick house.	1928	C	
29 Barkly Street Face brick house.	1930	С	
31 Barkly Street Face brick house, front fence and garage.	1933	С	
33 Barkly Street Weatherboard house and front fence.	1935	C	
26 Barkly Street Weatherboard house and brick front fence.	1932	С	
35 Barkly Street Face brick house and front fence.	1932	С	
35 Burke Street Face brick house.	1936	С	
74 Burke Street Spanish Mission style house and rear garage.	1930	С	

¥.

## PRIVATE BUILDING - INTER-WAR YEARS

#### Page 2 of 6

<u>Date</u>	<u>Recomm-</u> endatio	
1936 e house	С	
1920s-1	930s C	
1935 Se.	<sup>-</sup> C	
1925	С	
S	C	-
c.1900, m trees, 1920s/19 ick 1940s/19	930s/ 950s C C	
1938	С	
1941 la and	С	
2)1934 balm	? C	
1932 - Picola.	С	í.
1931 rear	С	
1935	С	
	1936         e house       1920s-1         ce.       1935         se.       1935         ind       1938         id gate       1938         m trees, ick       1920s/19         ick       1938         1938       1941         1a and       1)C.1934         palm       1932         - Picola.       1931         rear       1931	e house       1936       C         le house       1920s-1930s       C         ce.       1935       C         se.       1935       C         idgate       1925       C         m trees, isd gate       1938       C         m trees, isd gate       1940s/1930s/       C         ick       1940s/1950s       C         1938       C       C         la and       1)C.1934?       C         and       1)C.1934?       C         palm       1932       C         rear       1931       C

## PRIVATE BUILDING - INTER-WAR YEARS

#### Page 3 of 6

	Date	<u>Recomm-</u> endation	<u>Page</u>
26 High Street Weatherboard house.	1925	С	
71-73 High Street Two shops (originally three) - Annears Building.	1933	C.A.	
168 High Street Single storey shop.	1900s or 1910s 1920s-1930s	C.A.	
232 High Street A.C. sheet house.	1928	C.A.	
234 High Street Rendered house.	1928	С.А.	
236 High Street Rendered Spanish Mission style house.	1925	C.A.	е (*)
34 Inkerman Street Weatherboard house.	1920s or 1930s	С	
36 Inkerman Street Weatherboard house.	1920s or 1930s	С	
3 Kars Street Weatherboard house.	1935	С	
45 Kars Street Weatherboard shop building and attached house.	1938?	С	1
82 Majorca Road Weatherboard house.	1920s-1930s	С	
18 Mariners Reef Road Weatherboard house.	1935	С	
36 Napier Street A.C. sheet clad house.	1935	С	
46 Napier Street Weatherboard house and shop building.	1946	С	



## PRIVATE BUILDING - INTER-WAR YEARS

## Page 4 of 6

	Date	<u>Recomm-</u> Page endation
50 Napier Street Weatherboard house.	1938	С
80 Napier Street Rendered house with garage.	1937	C.A.
89 Napier Street A.C. sheet clad house and front gates.	1930?	С
25 Newton Street Rendered adobe house.	1934	L.P.P. Cons. Area: Mary- borough West
l Nightingale Street Brick house and front fence.	1938	C
3 Nightingale Street Front fence from demolished fence.	1920s-1930s	С
5 Nightingale Street House	1939	С
7 Nightingale Street House	1934	С
29 Nolan Street Weatherboard house.	c.1930?	С
56? Nolan Street Former cinema - Paramount Theatre.	1926	L.P.P. Cons. Area: High St Nolan St.
5 Outtrim Street Face brick house.	1934	С
44 Palmerston Street Brick house and front fence.	1935?	С
47 Palmerston Street Weatherboard house.	1935?	С

\*

1

.

#### PRIVATE BUILDING - INTER-WAR YEARS

#### Page 5 of 6

48 Palmerston Street 1922 C Weatherboard house.	
52 Palmerston Street 1935? C Face brick house and front fence.	
54 Palmerston Street 1933? C Face brick house.	
13 Park Road c.1930 L.P.P. Weatherboard house. pre 1884 main Cons. body? Area: Park Road	
15 Peel Street 1935 C A.C. sheet clad and weatherboard house.	
17 Raglan Street 1920? C Weatherboard house.	
31 Raglan Street 1934 C Face brick house and front fence.	
47 Raglan Street 1935? C Face brick house.	
49 Raglan Street 1935? C Face brick house.	
53 Raglan Street 1935? C Weatherboard house.	
61 Raglan Street 1934? C Face brick house.	
162 Railway Street 1940? C Face brick house.	
210 Railway Street 1930? C Face brick residence.	

## PRIVATE BUILDING - INTER-WAR YEARS

## Page 6 of 6

	Date	<u>Recomm-</u> endation	Page
270 Railway Street Weatherboard and A.C. sheet clad house - Delmay.	1931?	C.A.	
53 Wellington Street Weatherboard house.	1940?	С	
55 Wellington Street Face brick house.	1947?	С	•••
59 Wellington Street Face brick residence.	1920?	С	
60 Wellington Street Weatherboard house.	1934	С	

1

## PRIVATE BUILDING - INTER WAR YEARS, POST WORLD WAR 2

	Date	<u>Recomm-</u> endation	Page
60 Clarendon Street Concrete block commercial premises.	1930s/1940s/ 1950s	C	
109 Clarendon Street N.E. cnr. Wills Street Corrugated iron garage.	early/mid 20th century?	С	
3 Havelock Street Rendered brick commercial premises.	1930s/1950s	C	
61 High Street Combined shop and residence.	1930s/1940s/ 1950s	C.A.	
79 High Street Rendered commercial premises. (Museum)	1930s/1950s	С.А.	
84-86 High Street Motor garage.	1930s/1950s	C.A.	
83 High Street Two storey shop.	1930s/1940s/ 1950s	C.A.	
112–114 High Street Two rendered shops.	1930s	C.A.	
72 Sutton Street Rendered house.	1920s/1930s/ 1940s/1950s/ 1960s	С	

City of Maryborough Heritage Study

· · ·

#### PRIVATE BUILDING - POST WORLD WAR 2

## Page 1 of 2

	Date	<u>Recomm-</u> Page endation	
Alma Street Small one room face brick shop	1950s/1960s		
5 Arthur Avenue Cream face brick house - Havilah.	1960s	C	
76 Burke Street Two storey face brick house.	1948	C	
S.E. cnr. Burns and Christian Streets, Face brick factory.	1930s/1940s/ 1950s/1960s	С	
<pre>17 Derby Road Face brick house - Ambleside and front fence.</pre>	1946	C	
21 Derby Road Face brick house and front fence.	1952	C	
18 Gearing Street Timber house.	1964	P.F.S. - C	
96 Gillies Street Weatherboard house.	1946	С	
125 Gillies Street Rendered (concrete block) house.	1952	С	
233 Gladstone Street Rendered brick veneer residence	1950	С	
67 Goldsmith Street Rendered house.	1950	С	
35 Inkerman Street Rendered brick residence and face brick front fence.	1949	L.P.P. Cons. Area: Mary- borough West	

:

City of Maryborough Heritage Study

#### - 27 -

## PRIVATE BUILDING - POST WORLD WAR 2

## Page 2 of 2

	Date	<u>Recomm-</u> Page endation
49 Inkerman Street Cream face brick house.	c.1950	
106-108 Inkerman Street Timber house.	1967	P.F.S. - C
100 Inkerman Street Brick residence.	1949	Ç
107 Inkerman Street Front fence.	c.1950	C.A.
42 Mariners Reef Road Cream face brick and timber house.	1960	С
45 Mariners Reef Road Concrete block house.	1946	С
52 Napier Street Face brick house.	1954	С
88 Napier Street Cream face brick house.	1948	С
128 Park Road Limestone house.	1963	P.F.S. - C
29 Peel Street Rendered house.	1947	С
125 Railway Street Rendered house.	1952	С
Off Stoneham Drive, Domed adobe building.	Early 1970s	L.P.P.
37 Victoria Street Wrought iron and cream face brick front fence.	1950s?	С

#### PRIVATE BUILDING - VICTORIAN

#### Page 1 of 4

	<u>Date</u>	<u>Recomm-</u> endation	Page
Argyle Road Former Primitive Methodist Church, Later Methodist Church, Now Uniting Church.	1876	L.P.P. Cons. Area: Mary- borough East	
20 Argyle Road Weatherboard cottage.	1870s 1880s or 1890s 1920s–1930s	С	
28 Albert Street Weatherboard house and rear cypress tree.	1887	С	
10 Argyle Road Weatherboard cottage.	1870s/ 1880s or 1890s	С	
34 Barkly Street Face brick residence.	1864	L.P.P. Cons. Area: Barkly St Inkerman St.	
25 Clarendon Street Weatherboard house.	1880s/1890s	C	
2 Dundas Road Weatherboard cottage.	1880s/1890s	С	
31 Dundas Road Sandstone house.	1881	L.P.P.	
105 Gillies Street Weatherboard cottage with some A.C. sheet clad walls	1870s 1880s or 1890s	С	
100–102 High Street Two shops.	1900s/1910s/ 1920s	L.P.P. Cons. Area: High St Nolan St.	

:

## PRIVATE BUILDING - VICTORIAN

#### Page 2 of 4

	Date	<u>Recomm-</u> Page endation
148–150 High Street Three single storey shops.	19th century?	C.A.
155 High Street Flagstaff Hotel	1890s	C.A.
157-161 High Street Three single and double storey shops.	1880s or 1890s	С.А.
177A High Street Face brick cab building.	Early 1890s	L.P.P. Cons. Area: High St Nolan St.
183 High Street Duochromatic brick house - Mont St. Quentin.	Betw. 1885 and 1890	
204-208 High Street Cement rendered shop and face brick commercial premises - Colman's.	1882	L.P.P. Cons. Area: High St.
<ul> <li>Rear High Street .</li> <li>1) Two storey rear brick building and</li> <li>2) Two storey brick residence on the Alma Street frontage.</li> </ul>	19th century?	L.P.P. Cons. Area: High St Nolan St.
7 Higham Street Weatherboard house.	1895?	С
99 Inkerman Street Weatherboard cottage.	19th century	С
116 Inkerman Street Weatherboard house.	1850s/1860s/ 1870s/1880s	С
121 Inkerman Street Weatherboard house.	19th century	С

### PRIVATE BUILDING - VICTORIAN

### Page 3 of 4

	Date	Recomm-	Page
N.W. cnr. Inkerman and Inkerman Streets, Weatherboard residence.	c.1890/1900	<u>endation</u> L.P.P. Cons. Area: Mary- borough West	
10 Kars Street Weatherboard house.	19th century/ 1900s	С	
4 Mariners Reef Road Weatherboard cottage.	1875?	С	
56 Napier Street Weatherboard	C.1890/1900- 1893?	С	
60 Napier Street Weatherboard residence.	1893?	С.А.	
65 Napier Street Weatherboard house.	1890?	C.A.	
l Newton Street Weatherboard residence.	1896		
10 Nightingale Street Weatherboard house, Originally Joyce Private School.	1883	L.P.P. Cons. Area: Mary- borough West	
<ul> <li>3 Palmerston Street</li> <li>1) Worsley Cottage and</li> <li>2) rear slab hut from <pre>Plaistow pastoral run and</pre> 3) outbuildings. </li></ul>	<ol> <li>1894</li> <li>1844</li> <li>19th &amp; early 20th century.</li> </ol>	R.N.E. L.P.P. Cons. Area: Mary- borough West	
3-5 Park Road Face brick house.	1887/1888	L.P.P. Cons. Area: Park Road	

#### PRIVATE BUILDING - VICTORIAN

### Page 4 of 4

	Date	Recomm- Page
7 Park Road Lorraine, Weatherboard house.	1888	<u>endation</u> L.P.P. Cons. Area: Park Road
11 Park Road Duochromatic face brick residence.	1892/1893	L.P.P. Cons. Area: Park Road
21 Park Road Duochromatic face brick residence.	1890	L.P.P. Cons. Area: Park Road
54 Raglan Street Weatherboard cottage.	1880s or 1890s	С
56 Raglan Street Weatherboard cottage.	1880s or 1890s	С
153 Railway Street Weatherboard house.	1870s 1880s or 1890s	С
196 Railway Street Weatherboard house.	1880s or 1890s	С
18 Victoria Street Weatherboard house.	1895?	С

# PRIVATE BUILDING - VICTORIAN/EDWARDIAN

### Page 1 of 9

	<u>Date</u>	<u>Recomm-</u> endation	<u>Page</u>
23 Albert Street Weatherboard House	1900s or 1910s 1880s or 1890s		
13 Argyle Road Weatherboard house.	1900s or 1910s	С	
75 Burke Street Weatherboard house.	c.1890/1900	С	
30 Albert Street Weatherboard house.	19th century/ 1900s	C	
9 Barkly Street Weatherboard house.	1880s or 1890s 1900s or 1910s	С	
11 Barkly Street Weatherboard house.	1880s or 1890s 1900s or 1910s	С	
14 Barkly Street Weatherboard house.	1880s or 1890s 1900s or 1910s	С	
15 Barkly Street Weatherboard house.	1900s or 1910s 1950s	C	
79 Burke Street Weatherboard house.	c.1890/1900	С	
81 Burke Street Weatherboard house.	1880s or 1890s 1900s or 1910s	С	
85 Burke Street Weatherboard residence.	c.1890/1900	С	
95 Burke Street Weatherboard house.	c.1890/1900	С	
98 Burns Street Weatherboard house.	1880s/1890s/ 1900s/1910s	С	

1

#### - 33 -

### PRIVATE BUILDING - VICTORIAN/EDWARDIAN

### Page 2 of 9

	Date	<u>Recomm-</u> endation	<u>Page</u>
104 Burns Street Weatherboard cottage.	1880s or 1890s 1900s or 1910s	C	
4 Casey Street Weatherboard house.	1880s/1890s/ 1900s/1910s	C	
17 Clarendon Street Weatherboard house.	1880s/1890s/ 1900s/1910s	С	
35 Clarendon Street Weatherboard house.	c.1890/1900	С	
43 Clarendon Street Weatherboard house.	1880s/1890s/ 1900s/1910s	С	
<b>49</b> Derby Road Weatherboard house.	1880s/1890s/ 1900s/1910s	С	
53 Derby Road Weatherboard house.	1880s/1890s/ 1900s/1910s	С	
3 Dundas Road Weatherboard house and mature Canary Island palm tree.	1880s/1890s/ 1900s/1910s	C	
5 Dundas Road Weatherboard house.	1880s/1890s/ 1900s/1910s	С	
7 Dundas Road Weatherboard house.	1880s/1890s/ 1900s/1910s	С	
14 Dundas Road Weatherboard house.	1880s/1890s/ 1900s/1910s	С	
16 Dundas Road Weatherboard house.	1880s/1890s/ 1900s/1910s	С	
9 Fraser Street Weatherboard house.	1880s/1890s/ 1900s/1910s/ 1920s/1930s	С	
15 Fraser Street Weatherboard house.	1880s/1890s/ 1900s/1910s	С	

2

x

#### - 34 -

# PRIVATE BUILDING - VICTORIAN/EDWARDIAN

# Page 3 of 9

	<u>Date</u>	<u>Recomm-</u> endation	<u>Page</u>
17 Fraser Street Weatherboard house and mature palm.	1880s/1890s/ 1900s/1910s	С	
21 Fraser Street Weatherboard house.	1880s/1890s/ 1900s/1910s	С	
120 Gillies Street Weatherboard house.	c.1890/1900	С	
227 Gladstone Street Weatherboard residence.	c.1890/1900	C.A.	
236 Gladstone Street Weatherboard cottage, S.E. cnr. Newton Street.	19th/20th century	С	
237 Gladstone Street Weatherboard residence.	c.1890, 1920s/ 1930s	С	
239 Gladstone Street Weatherboard residence.	19th century/ 1900s, 1920s, later	С	
265 Gladstone Street Weatherboard cottage.	19th century/ 1900s, 1920s/ 1930s	С	
45 Goldsmith Street Weatherboard house.	c.1890/1900	С	
11 High Street Weatherboard house.	c.1890/1900	С	
12 High Street Weatherboard house.	c.1890	С	
90 High Street Single storey shop.	19th century/ 1900s	C.A.	
160 High Street Two storey shop.	19th century?	C.A.	

City of Maryborough Heritage Study

# PRIVATE BUILDING - VICTORIAN/EDWARDIAN

#### Page 4 of 9

	Date	<u>Recomm-</u> Page endation
169 High Street Two storey face brick shop.	late 19th century	L.P.P. Cons. Area: High St Nolan St.
170-174 High Street Three single storey shops.	19th century/ 1900s	L.P.P.
171 High Street Timber shops with original timber shopfronts.	19th century/ 1900s	С.А.
8 Higham Street Weatherboard house.	c.1900	С
9 Higham Street Weatherboard house.	c.1890s/1900s	С
ll Higham Street Weatherboard house.	c.1890/1900	С
12 Holyrood Street Weatherboard house.	1880s or 1890s 1900s or 1910s	
12 Inkerman Street Weatherboard house.	1880s or 1890s 1900s or 1910s	
30 Inkerman Street Brick and weatherboard residence.	1880s or 1890s 1900s or 1910s	
41 Inkerman Street Weatherboard house.	1880s or 1890s 1900s or 1910s	
91 Inkerman Street Weatherboard house.	1880s or 1890s 1900s or 1910s	
117 Inkerman Street Weatherboard house.	1880s or 1890s 1900s or 1910s	
120 Inkerman Street Weatherboard house.	1880s or 1890s 1900s or 1910s	
24 Kars Street Weatherboard house.	1880s or 1890s 1900s or 1910s	

#### - 36 -

# PRIVATE BUILDING - VICTORIAN/EDWARDIAN

### Page 5 of 9

	Date	<u>Recomm-</u> Page endation
30 Kars Street Weatherboard cottage - Grenville.	1880s or 1890s 1900s or 1910s	
35 Kars Street Weatherboard house.	1880s or 1890s 1900s or 1910s	
61 Kars Street Weatherboard house.	1880s or 1890s 1900s or 1910s	
63 Kars Street Weatherboard house.	1880s or 1890s 1900s or 1910s	
<b>85</b> Kars Street Weatherboard house.	1880s or 1890s 1900s or 1910s	
94 Kars Street Weatherboard house - moved here.	1880s or 1890s 1900s or 1910s 1980s/1990s	
96 Kars Street Weatherboard cottage.	1880s or 1890s 1900s or 1910s	
23 Logan Street Weatherboard house.	1880s or 1890s 1900s or 1910s	
34 Logan Street Weatherboard house.	1895?	
8 Majorca Road Weatherboard house.		
9 Majorca Road Weatherboard house.	1880s or 1890s 1900s or 1910s	
87 Majorca Road Weatherboard house.	1880s or 1890s 1900s or 1910s	
12 Mariners Reef Road Weatherboard house.	1880s or 1890s 1900s or 1910s	
6 McKean Street Weatherboard house.	1880s or 1890s 1900s or 1910s	
16 Napier Street Weatherboard	1880s or 1890s 1900s or 1910s	

## PRIVATE BUILDING - VICTORIAN/EDWARDIAN

### Page 6 of 9

	Date	<u>Recomm-</u> endation	Page
18 Napier Street Weatherboard house.	1880s or 1890s 1900s or 1910s		
30 Napier Street Weatherboard house.	1895?		
40 Napier Street Weatherboard house.	1908?		
48 Napier Street Weatherboard house.	1895?		
7 Newton Street Weatherboard house built in stages.	1915?	G	
20 Outtrim Street Weatherboard house.	1880s or 1890s 1900s or 1910s		
30 Palmerston Street Weatherboard house.	1895?		
32 Palmerston Street Weatherboard house.	1880s or 1890s 1900s or 1910s		
49 Palmerston Street Weatherboard house.	1880s or 1890s 1900s or 1910s		
67 Palmerston Street Weatherboard house.	1880s or 1890s 1900s or 1910s		
65 Park Road Weatherboard cottage.	1880s or 1890s 1900s or 1910s		
77 Park Road Weatherboard cottage.	1880s or 1890s 1900s or 1910s		
8 Raglan Street Weatherboard house.	1895?		
13 Raglan Street Weatherboard house.	1880s or 1890s 1900s or 1910s		
16 Raglan Street Weatherboard house.	1880s or 1890s 1900s or 1910s		

## PRIVATE BUILDING - VICTORIAN/EDWARDIAN

### Page 7 of 9

	Date	<u>Recomm-</u> Page endation
18 Raglan Street Weatherboard house.	1880s or 1890s 1900s or 1910s	
20 Raglan Street Weatherboard house.	1880s or 1890s 1900s or 1910s	
23 Raglan Street Weatherboard house.	1880s or 1890s 1900s or 1910s	
25 Raglan Street Weatherboard house.	1880s or 1890s 1900s or 1910s	
26 Raglan Street Weatherboard house.	1880s or 1890s 1900s or 1910s	
29 Raglan Street Weatherboard house.	1880s or 1890s 1900s or 1910s	
55 Raglan Street Brick house.	1880s or 1890s 1900s or 1910s	
194 Railway Street Weatherboard house.	1895?	
242 Railway Street Weatherboard house and garage.	1880s or 1890s 1900s or 1900s 1920s-1930s	
262 Railway Street N.E. cnr. Taylor Street Weatherboard house and rear outbuildings.	1880s or 1890s 1900s or 1910s	
268 Railway Street Weatherboard house.	1880s or 1890s 1900s or 1910s	
304 Railway Street Weatherboard house, front hedge and mature exotic planting.	1880s or 1890s 1900s or 1910s 1920s-1930s	
17 Spring Street Weatherboard house.	1880s or 1890s 1900s or 1910s	
3 Sutton Street Weatherboard former church.	1880s or 1890s 1900s or 1910s	

1 .

# PRIVATE BUILDING - VICTORIAN/EDWARDIAN

#### Page 8 of 9

	Date	<u>Recomm-</u> endation	Page
25 Sutton Street Weatherboard house.	1880s or 1890s 1900s or 1910s		
30 Sutton Street Weatherboard house.	1880s or 1890s 1900s or 1910s		
24-26 Tuaggra Street N.W. cnr. Burns Street Two weatherboard shops and large exotic tree at rear.	1880s or 1890s 1900s or 1910s	C	u.
26 Tullaroop Road Weatherboard house.	1880s or 1890s 1900s or 1910s	С	
16 Victoria Street Weatherboard house.	1880s or 1890s 1900s or 1910s	С	
20 Victoria Street Weatherboard house.	1895?	С	
22 Victoria Street Weatherboard house.	1895?	С	
25 Victoria Street Weatherboard house.	1895?, 1900s/1910s? 1920s/1930s	С	
26 Victoria Street Weatherboard house.	1892?	С	
28 Victoria Street Weatherboard house.	c.1890/1900	С	
<b>43 V</b> ictoria Street Weatherboard house.	1895?	С	

### PRIVATE BUILDING - VICTORIAN/EDWARDIAN

#### Page 9 of 9

58 Wellington Street Face brick residence.

-

19th century

Date

endation L.P.P. Cons. Area: Maryborough West Page

Recomm-

City of Maryborough Heritage Study

1 1

# PRIVATE BUILDING - VICTORIAN, EDWARDIAN, INTER-WAR

### Page 1 of 1

	Date	<u>Recomm-</u> endation	Page
<b>45</b> Dundas Road Weatherboard house.	1880s/1890s/ 1900s/1910s/ 1920s/1930s		
<b>79 In</b> kerman Street <b>Fuller</b> s Bakery buildings.	1880s or 1890s 1900s or 1910s 1920s-1930s		
11 Outtrim Street Weatherboard house.	1897?		
12 Outtrim Street Weatherboard house.	1895?		
59 Palmerston Street Weatherboard house and two outbuildings.	1895 and later?		
63 Raglan Street Weatherboard house.	1880s or 1890s 1900s or 1910s		
30 Victoria Street Weatherboard house.	1880s or 1890s 1900s or 1910s 1920s-1930s	С	

· ·· .

1 1

### PRIVATE BUILDING - VICTORIAN, EDWARDIAN, INTER-WAR, POST WORLD WAR TWO

#### Page 1 of 1

	Date	<u>Recomm-</u> endation	<u>Page</u>
N.W. cnr. Phelans Road and Gladstone Street. Farm outbuildings.	1880s or 1890s 1900s or 1910s 1920s or 1930s 1940s/1950s/ 1960s		
85-87 High Street Originally four shops.	1880s or 1890s 1900s or 1910s 1920s-1930s 1940s/1950s		
92 High Street Single storey shop.	1900s or 1910s 1920s-1930s 1940s/1950s		
104 High Street Face brick faced single storey weatherboard shop.	1880s or 1890s 1900s or 1910s 1920s-1930s 1940s/1950s		

# PRIVATE BUILDING - VICTORIAN/POST WORLD WAR TWO

### Page 1 of 1

	Date	<u>Recomm-</u> endation	Page
186 High Street Offices – former London timber shopfronts.	1870s 1880s or 1890s 1950s/1960s		

# PRIVATE BUILDING - VICTORIAN AND THROUGHOUT THE 20TH CENTURY

### Page 1 of 1

	Date	<u>Recomm-</u> endation	Page
Cemetery Road Maryborough Cemetery	1859	H.B.R R.N.E. L.P.P.	

#### PRIVATE PLANTING

### Page 1 of 2

	Date	<u>Recomm-</u> endation	<u>Page</u>
29 Argyle Road Norfolk Island pine tree.	1920s/1930s/ 1940s/1950s/ 1960s	С	
27 Albert Street Mature exotic tree on property boundary with no.25.	1920s/1930s/ 1940s/1950s	С	
28 Albert Street Weatherboard house and rear cypress tree.	1887	С	
4 Barkly Street Norfolk Island pine tree.	1920s-1930s	С	
60 Derby Road Mature palm near road.		С	
28 High Street Eucalypt tree on rear boundary.	1940s/1950s/ 1960s	С	
17 Fraser Street Weatherboard house and mature palm.	1880s/1890s/ 1900s/1910s	С	
24-26 Tuaggra Street N.W. cnr. Burns Street Large exotic tree at rear.	1880s or 1890s 1900s or 1910s	С	
11 Dundas Road Mature Canary Island palm tree.	c.1935	С	
240 Gladstone Street Mature palm tree.	1900s or 1910s 1920s-1930s 1940s		
254 Gladstone Street Two mature Canary Island palm trees.	1900s or 1910s 1920s-1930s		

#### PRIVATE PLANTING

#### Page 2 of 2

	Date	<u>Recomm-</u> endation	<u>Page</u>
7 Park Road Lorraine, Weatherboard house.	1888	L.P.P. Cons. Area: Park Road	
S.W. cnr. Wellington and	1)C.1934?		

7 Havelock Streets 2)1934 Mature Canary Island palm tree and weatherboard house.

1 1



City of Maryborough Heritage Study

-

5 1

- 46 -

# PUBLIC BUILDING - POST WORLD WAR 2

### Page 1 of 1

Date	<u>Recomm-</u> endation	Page	
1970s/1980s	L.P.P.		

End Stoneham Drive Water treatment works.

-

### PUBLIC BUILDING - EDWARDIAN

### Page 1 of 1

	Date	<u>Recomm-</u> Page endation
Park Road Band Rotunda, Prince's Park. (H.N. Phillips)	1905	R.N.E. L.P.P. Cons. Area: Princes Park

### PUBLIC BUILDING - VICTORIAN

## Page 1 of 1

		Date	<u>Recomm-</u> endation	<u>Page</u>
Mar	<sup>6</sup> Burns Street yborough engine shed and concrete water tower.	From 1887		
	netery Road Yyborough Cemetery	1859	H.B.R. R.N.E. L.P.P.	
Mar Ori L	High Street yborough City Library, ginally Maryborough Free ibrary and Reading Room, . cnr. Tuaggra Street.	1880 1897-1898	R.N.E. L.P.P. Cons. Area: High St. Nolan St	
Gra	k Road ndstand, nce's Park.	1895	H.B.R. R.N.E. L.P.P.	
Evan in se po	bot Road nsford Reservoir and cast ron supply main to the ervice basin/settling ond, t of Evansford.	1882	L.P.P.	
Mary go pl	Victoria Street yborough Railway Station oods shed, mature exotic lanting and site, . cnr. Nolan Street.	1890-1891	H.B.R. R.N.E. L.P.P. Cons. Area: Mary- borough West	
Mar Ori L S.W Par Gran Prin Tall Evan Evan East Off Mary go	yborough City Library, ginally Maryborough Free ibrary and Reading Room, . cnr. Tuaggra Street. k Road ndstand, nce's Park. bot Road nsford Reservoir and cast ron supply main to the ervice basin/settling ond, t of Evansford. Victoria Street yborough Railway Station oods shed, mature exotic lanting and site,	1897-1898 1895 1882	R.N.E. L.P.P. Cons. Area: High St Nolan S H.B.R. R.N.E. L.P.P. L.P.P. L.P.P. Cons. Area: Mary- borough	

# PUBLIC/PRIVATE BUILDING - VICTORIAN

#### Page 1 of 1

	Date	<u>Recomm-</u> endation	Page
Dundas Road Isabella Warton Place original building - origin the Ladies Benevolent Soci Between Gladstone and Hope S	iety.	L.P.P.	

#### SOCIO-ECONOMIC MIX IN THE TOWN

### Page 2 of 17

	<u>Date</u>	<u>Recomm-</u> endation	Page
Dundas Road Isabella Warton Place original building - original the Ladies Benevolent Societ Between Gladstone and Hope Str	у,	L.P.P.	
18 Gearing Street Timber house.	1964	С	
86 Gillies Street Weatherboard house.	1900s or 1910s		
<pre>105 Gillies Street Weatherboard cottage with some    A.C. sheet clad walls.</pre>			
227 Gladstone Street Weatherboard residence.	1880s or 1890s 1900s or 1910s		
233 Gladstone Street Rendered brick veneer residence	1950 e.		
234 Gladstone Street Weatherboard cottage.	1860s/1870s 1880s or 1890s 1900s or 1910s		
237 Gladstone Street Weatherboard residence.	1880s or 1890s 1900s or 1910s 1920s-1930s		
239 Gladstone Street Weatherboard residence.	1880s or 1890s 1900s or 1910s 1920s-1930s		
265 Gladstone Street Weatherboard cottage.	1880s or 1890s 1900s or 1910s		
37 Goldsmith Street Weatherboard house.	1900s or 1910s		
45 Goldsmith Street Weatherboard house.	1880s or 1890s 1900s or 1910s		
47 Goldsmith Street Residence - Werringulla and rear garage.	1941		

1

City of Maryborough Heritage Study

Ň

# SOCIO-ECONOMIC MIX IN THE TOWN

## Page 3 of 17

	Date	<u>Recomm-</u> Page endation
67 Goldsmith Street Rendered house.	1950	
9 High Street Cement rendered house – Picol	1932 la.	
11 High Street Weatherboard house.	1880s or 1890s 1900s or 1910s	
13 High Street Face brick house and rear rendered garage.	1931	
22 High Street Roughcast house.	1935	
26 High Street Weatherboard house.	1925	
46 High Street Weatherboard house.	1904	L.P.P. Cons. Area: Mary- borough West
183 High Street Duochromatic brick house - Mont St. Quentin.	Betw. 1885 and 1890	
21 Higham Street Weatherboard cottage and picket fence.	1900s or 1910s	
5 Inkerman Street Weatherboard house.	1907?	
9 Inkerman Street Weatherboard house.	1910?	
28 Inkerman Street Weatherboard house - Kentville	1900s or 1910s e.	
12 Inkerman Street Weatherboard house.	1880s or 1890s 1900s or 1910s	

in .

4

### SOCIO-ECONOMIC MIX IN THE TOWN

#### Page 4 of 17

	Date	<u>Recomm-</u> endation	Page	
35 Inkerman Street Rendered brick residence and face brick front fence.	1949			
38 Inkerman Street Face brick house.	1900s or 1910s 1920s–1930s 1950s/1960s			
49 Inkerman Street Cream face brick house.	c.1950			•••
92 Inkerman Street Weatherboard house.	1900s or 1910s			
100 Inkerman Street Brick residence.	1949			
102 Inkerman Street Weatherboard residence.	1900s or 1910s			
106-108 Inkerman Street Timber house.	1967			
107 Inkerman Street Front fence.	c.1950			
116 Inkerman Street Weatherboard house.	1850s/1860s/ 1870s 1880s or 1890s			
121 Inkerman Street Weatherboard house.	1870s 1880s or 1890s			
N.W. cnr. Inkerman and Inkerman Streets, Weatherboard residence.	c.1890/1900	L.P.P. Cons. Area: Mary- borough West		
10 Kars Street Weatherboard house.	1860s/1870s 1880s or 1890s			
11 Kars Street Weatherboard house.	18907?			

### Page 5 of 17

	Date	<u>Recomm-</u> endation	Page
24 Kars Street Weatherboard house.	1880s or 1890s 1900s or 1910s		
30 Kars Street Weatherboard cottage - Grenville.	1880s or 1890s 1900s or 1910s		
61 Kars Street Weatherboard house.	1880s or 1890s 1900s or 1910s		
96 Kars Street Weatherboard cottage.	1880s or 1890s 1900s or 1910s		
23 Logan Street Weatherboard house.	1880s or 1890s 1900s or 1910s		
34 Logan Street Weatherboard house.	1895?		
7 Lowenstein Street Weatherboard house.	c.1890/1900s	L.P.P. Cons. Area: Mary- borough East	
8 Majorca Road Weatherboard house.			
9 Majorca Road Weatherboard house.	1880s or 1890s 1900s or 1910s		
10 Majorca Road	1900s or 1910s		
56 Majorca Road Face brick residence.	1900s?-1897?	L.P.P.	
82 Majorca Road Weatherboard house.	1920s-1930s		
102 Majorca Road Weatherboard house.	1900s or 1910s		
4 Mariners Reef Road Weatherboard cottage.	1875?		

÷.

j.

#### SOCIO-ECONOMIC MIX IN THE TOWN

### Page 6 of 17

	Date	<u>Recomm-</u> endation	Page	
16 Mariners Reef Road Weatherboard house.	1903?			
18 Mariners Reef Road Weatherboard house.	1935			
42 Mariners Reef Road Cream face brick and timber house.	1960		***	
45 Mariners Reef Road Concrete block house.	1946			
15 McKean Street Weatherboard house.	1900s or 1910s			
16 Napier Street Weatherboard	1880s or 1890s 1900s or 1910s			
28 Napier Street Weatherboard house.	1900s or 1910s			
30 Napier Street Weatherboard house.	1895?			
32 Napier Street Weatherboard house.	1900s or 1910s			
34 Napier Street Outbuildings	c.1925?			
36 Napier Street A.C. sheet clad house.	1935			
40 Napier Street Weatherboard house.	1908?			
46 Napier Street Weatherboard house and shop building.	1946			
48 Napier Street Weatherboard house.	1895?			
50 Napier Street Weatherboard house.	1938			

:

#### SOCIO-ECONOMIC MIX IN THE TOWN

### Page 7 of 17

	<u>Date</u>	<u>Recomm-</u> endation	<u>Page</u>		and the
52 Napier Street Face brick house.	1954				
56 Napier Street Weatherboard	1893?				
60 Napier Street Weatherboard residence.	1893?				
62 Napier Street Weatherboard residence.	1895?			•••	•
64 Napier Street Weatherboard house.	1901?				
65 Napier Street Weatherboard house.	1890?				
80 Napier Street Rendered house with garage.	1937				
88 Napier Street Cream face brick house.	1948				
89 Napier Street A.C. sheet clad house and front gates.	1930?				•
7 Newton Street Weatherboard house built in stages.	1915?				
25 Newton Street Rendered adobe house.	1934	L.P.P. Cons. Area: Mary- borough West			
43 Newton Street Weatherboard house.	1900s or 1910s				
l Nightingale Street Brick house and front fence.	1938				

### Page 8 of 17

	Date	<u>Recomm-</u> endation	Page
3 Nightingale Street Front fence from demolished fence.	1920s-1930s		
5 Nightingale Street House	1939		
7 Nightingale Street House	1934		
29 Nolan Street Weatherboard house.	1920s-1930s		
32 Nolan Street Weatherboard house.	1900s or 1910s		
5 Outtrim Street Face brick house.	1934		
11 Outtrim Street Weatherboard house.	1897?		
12 Outtrim Street Weatherboard house.	1895?		
26 Outtrim Street Weatherboard residence.	1880s or 1890s 1900s or 1910s		
Outtrim Street Weatherboard house.	1900s or 1910s		
31 Outtrim Street A.C. sheet clad house.	1936		
3 Palmerston Street 1) Worsley Cottage and 3) outbuildings.	<ol> <li>1894</li> <li>19th &amp; early 20th centuries.</li> </ol>	R.N.E. L.P.P. Cons. Area: Mary- borough West	
22 Palmerston Street Weatherboard house.	1900s or 1910s		

City of Maryborough Heritage Study

#### SOCIO-ECONOMIC MIX IN THE TOWN

## Page 9 of 17

	•	Date	<u>D</u>		<u>Recomm-</u> endation	Page	
26 Palmerston Street Face brick house.		1900s	or	1910s			
34 Palmerston Street Cement rendered brick? residence - Ernell, S.E. cnr. Havelock Street.		1940			L.P.P. Cons. Area- Mary- borough West		
45 Palmerston Street Weatherboard house.		1907?					
56 Palmerston Street Weatherboard residence.		1900s	or	1910s			
26 Palmerston Street Face brick house.	]	1900s	or	1910s			
30 Palmerston Street Weatherboard house.	]	1895?					
32 Palmerston Street Weatherboard house.		1880s 1900s					
44 Palmerston Street · Brick house and front fence.	]	1935?					
45 Palmerston Street Weatherboard house.	]	1907?					
47 Palmerston Street Weatherboard house.	]	1935?					
48 Palmerston Street Weatherboard house.	1	922					
49 Palmerston Street Weatherboard house.		880s 900s					
52 Palmerston Street Face brick house and front fence.	1	935?					
54 Palmerston Street Face brick house.	1	933?					

A

# SOCIO-ECONOMIC MIX IN THE TOWN

### Page 10 of 17

	Date	<u>Recomm-</u> endation	Page
56 Palmerston Street Weatherboard residence.	1900s or 1910s	5	
59 Palmerston Street Weatherboard house and two outbuildings.	1895 and later	?	
N.W. cnr. Wills and 65 Palmerston Streets Weatherboard house.	1915?	×.,	
67 Palmerston Street Weatherboard house.	1880s or 1890s 1900s or 1910s		
3-5 Park Road Face brick house.	1887/1888	L.P.P. Cons. Area: Park Road	
7 Park Road Lorraine, Weatherboard house.	1888	L.P.P. Cons. Area: Park Road	
11 Park Road Duochromatic face brick residence.	1892/1893	L.P.P. Cons. Area: Park Road	
13 Park Road Weatherboard house.	c.1930 pre 1884 main body?	L.P.P. Cons. Area: Park Road	
21 Park Road Duochromatic face brick residence.	1890	L.P.P. Cons. Area: Park Road	

:

1

## SOCIO-ECONOMIC MIX IN THE TOWN

### Page 11 of 17

	Date	<u>Recomm-</u> <u>Page</u> endation
25-27 Park Road Polychromatic face brick residence - Hadenham.	1902	H.B.R. R.N.E. L.P.P. Cons. Area: Park Road
29 Park Road Weatherboard residence.	1895/1896	R.N.E. L.P.P. Cons. Area: Park Road
33 Park Road Weatherboard residence.	1891	L.P.P. Cons. Area: Park Road
35 Park Road Weatherboard residence.	1900/1901	L.P.P. Cons. Area: Park Road
53 Park Road Weatherboard house.	1900s or 1910s	
56 Park Road Weatherboard house.	1905	
<b>65 Park</b> Road Weatherboard cottage.	1880s or 1890s 1900s or 1910s	
69 Park Road Weatherboard house.	1900s or 1910s	
<b>77</b> Park Road Weatherboard cottage.	1880s or 1890s 1900s or 1910s	
128 Park Road Limestone house.	1963	

### Page 12 of 17

		Date	<u>Recomm-</u> endation	Page
	3 Peel Street Weatherboard house.	1915?		
	15 Peel Street A.C. sheet clad and	1935		
	29 Peel Street Rendered house.	1947		
	29 Peel Street Rendered house.	1947		
	8 Raglan Street Weatherboard house.	1895?		
	13 Raglan Street Weatherboard house.	1880s or 1890s 1900s or 1910s		
	14 Raglan Street Weatherboard house and brick front fence.	1915?		
I	16 Raglan Street Weatherboard house.	1880s or 1890s 1900s or 1910s		
	17 Raglan Street √eatherboard house.	1920?		
] 	l8 Raglan Street Neatherboard house.	1880s or 1890s 1900s or 1910s		
2	20 Raglan Street leatherboard house.	1880s or 1890s 1900s or 1910s		
2 W	23 Raglan Street Meatherboard house.	1880s or 1890s 1900s or 1910s		
2 W	5 Raglan Street leatherboard house.	1880s or 1890s 1900s or 1910s		
2 W	6 Raglan Street eatherboard house.	1880s or 1890s 1900s or 1910s		
2 W	9 Raglan Street eatherboard house.	1880s or 1890s 1900s or 1910s		

### Page 13 of 17

	Date	<u>Recomm-</u> endation	Page	
31 Raglan Street Face brick house and front fence.	1934			
<b>47</b> Raglan Street Face brick house.	1935?			
49 Raglan Street Face brick house.	1935?		~~	
53 Raglan Street Weatherboard house.	1935?			
54 Raglan Street Weatherboard cottage.	1880s or 1890s			
55 Raglan Street Brick house.	1880s or 1890s 1900s or 1910s			
56 Raglan Street Weatherboard cottage.	1880s or 1890s			
61 Raglan Street Face brick house.	1934?			
63 Raglan Street Weatherboard house.	1880s or 1890s 1900s or 1910s			
125 Railway Street Rendered house.	1952			
153 Railway Street Weatherboard house.	1870s 1880s or 1890s			
159 Railway Street Weatherboard house.	1900s or 1910s			
162 Railway Street Face brick house.	1940?			
164 Railway Street Weatherboard house.	1904?			
184 Railway Street Weatherboard house.	1900s or 1910s			

### Page 14 of 17

	Date	<u>Recomm-</u> endation	<u>Page</u>	
194 Railway Street Weatherboard house.	1895?			
196 Railway Street Weatherboard house.	1880s or 1890s			
210 Railway Street Face brick residence.	1930?			***
238 Railway Street Weatherboard residence.	1900s or 1910s 1920s-1930s			
242 Railway Street Weatherboard house and garage.	1880s or 1890s 1900s or 1900s 1920s-1930s			
260 Railway Street S.E. cnr. Taylor Street Weatherboard house.	1905?			
262 Railway Street N.E. cnr. Taylor Street Weatherboard house and rear outbuildings.	1880s or 1890s 1900s or 1910s			
268 Railway Street Weatherboard house.	1880s or 1890s 1900s or 1910s			
270 Railway Street Weatherboard and A.C. sheet clad house - Delmay.	1931?			
304 Railway Street Weatherboard house, front hedge and mature exotic planting.	1880s or 1890s 1900s or 1910s 1920s-1930s			
17 Spring Street Weatherboard house.	1880s or 1890s 1900s or 1910s			
Off Stoneham Drive, Domed adobe building.	Early 1970s	L.P.P.		
3 Sutton Street Weatherboard former church.	1880s or 1890s 1900s or 1910s			

## SOCIO-ECONOMIC MIX IN THE TOWN

### Page 15 of 17

	<u>Date</u>	<u>Recomm-</u> Page endation
24 Sutton Street Weatherboard house.	1903?	
25 Sutton Street Weatherboard house.	1880s or 1890s 1900s or 1910s	
26 Sutton Street Weatherboard house.	1903?	-
30 Sutton Street Weatherboard house.	1880s or 1890s 1900s or 1910s	
40 Sutton Street Weatherboard house.	1905?	
72 Sutton Street Rendered house.	1920s-1930s 1940s/1950s	
18 Taylor Street Weatherboard house.	1880s or 1890s 1900s or 1910s 1920s-1930s	
l Tuaggra Street Weatherboard house.	1900s or 1910s	С
12A Tuaggra Street Weatherboard shop.	1900s or 1910s 1920s-1930s 1940s/1950s	С
24-26 Tuaggra Street N.W. cnr. Burns Street Large exotic tree at rear.	1880s or 1890s 1900s or 1910s	С
<pre>39 Tuaggra Street S.E. cnr. Alma Street Weatherboard house with a   face brick west side wall   on the Alma Street frontage.</pre>	c.1900?	L.P.P. Cons. Area: High St Nolan St.
26 Tullaroop Road Weatherboard house.	1880s or 1890s 1900s or 1910s	С

### Page 16 of 17

	Date	<u>Recomm-</u> endation	Page
16 Victoria Street Weatherboard house.	1880s or 1890s 1900s or 1910s	С	
18 Victoria Street Weatherboard house.	1895?	С	
20 Victoria Street Weatherboard house.	1895?	С	***
22 Victoria Street Weatherboard house.	1895?	С	
25 Victoria Street Weatherboard house.	1895?, 1900s/1910s? 1920s/1930s	C	×
26 Victoria Street Weatherboard house.	1892?	С	
28 Victoria Street Weatherboard house.	c.1890/1900	С	
30 Victoria Street Weatherboard house.	1880s or 1890s 1900s or 1910s 1920s-1930s	С	
31 Victoria Street Weatherboard house.	1920?	С	
<b>43 Victoria</b> Street Weatherboard house.	1895?	С	
55 Victoria Street Weatherboard house.	1900s/1910s	L.P.P. Cons. Area: Mary- borough West	
53 Wellington Street Weatherboard house.	1940?	С	

City of Maryborough Heritage Study

i.

### SOCIO-ECONOMIC MIX IN THE TOWN

### Page 17 of 17

	Date	<u>Recomm-</u> Page endation
55 Wellington Street Face brick house.	1947?	С
58 Wellington Street Face brick residence.	19th century	L.P.P. Cons. Area: Mary- borough West
59 Wellington Street Face brick residence.	1920?	С
60 Wellington Street Weatherboard house.	1934	С
17 Wills Street Weatherboard house.	1905?	С
22 Wills Street Weatherboard house.	1905?	С

### TRANSPORT

### Page 1 of 1

	Date	<u>Recomm-</u> endation	<u>Page</u>	
Off Burns Street Maryborough engine shed and concrete water tower.	From 1887			
177A High Street Face brick cab building.	Early 1890s	L.P.P. Cons. Area: High St Nolan St.		····
Off Victoria Street Maryborough Railway Station goods shed, mature exotic planting and site, N.E. cnr. Nolan Street.	1890-1891	H.B.R. R.N.E. L.P.P. Cons. Area: Mary- borough West	e	

STONE LINED DRAINS, BENEATH THE CENTRE OF THE CITY, MARYBOROUGH.

CONSTRUCTED:

1871-1898<sup>2</sup>

BY 1880 BETWEEN NOLAN AND TUAGGRA STREET<sup>2</sup>

1880 PRINCES PARK SECTION<sup>2</sup>

1885 BLACKMAN'S LEAD DRAIN JUNCTION<sup>2</sup>

C.1885 FROM MAJORCA ROAD AREA (INKERMAN STREET)<sup>2</sup>

1896 FROM KARS TO BROUGHAM STREET<sup>2</sup>

1898 COMPLETED - BROUGHAM STREET TO DERBY ROAD AND AT NORTH END TO TULLAROOP ROAD<sup>2</sup>

(1854 IRONBARK DRAIN CONSTRUCTED NOLAN STREET FROM HIGH TO ALMA STREETS 1884 RENEWED<sup>2</sup>)

THEMES ILLUSTRATED BY THIS PLACE:

DEGREE OF SIGIFICANCE:

EXTENT OF SIGNIFICANCE:

**RECOMMENDATIONS:** 


LOCAL GOVERNMENT AND GROWTH OF THE TOWN

LOCAL SIGNIFICANCE

ALL OF THE MAPPED DRAINS, SITES AND ADJACENT LAND TO A WIDTH OF 6 METRES FROM EVERY BANK

LOCAL PLANNING PROTECTION

CONSERVATION AREAS IN PARTS: MARYBOROUGH WEST AND PRINCES PARK - SEE MAPS



BLUESTONE LINED WATER CHANNEL SERVING FORMER CARISBROOK WATER SUPPLY DAM,

(THIS PLACE IS IN THE SHIRE OF TULLAROOP)

CONSTRUCTED:

19TH CENTURY

THEMES ILLUSTRATED BY THIS PLACE:

LOCAL GOVERNMENT AND GROWTH OF THE TOWN (CARISBROOK)

DEGREE OF SIGNIFICANCE:

EXTENT OF SIGNIFICANCE:

LOCAL SIGNIFICANCE

ENTIRE STONE LINED CHANNEL AND SITES TO A RADIUS OF 100 METRES

**RECOMMENDATIONS:** 

LOCAL PLANNING PROTECTION

City of Maryborough Heritage Study

Bluestone Lined Water Channel Cont.

CULTURAL SIGNIFICANCE:

This structure is an excellent example of the quite substantial engineering structures constructed out of local stone during the 19th and early 20th centuries to serve public needs, in this case water supply. Apart from its historic significance, this channel is also a significant component in the immediate landscape. The only comparable structures in the district are the stone lined stormwater drainage channels in Maryborough.

**HISTORY:** 

Original Use:

Part of Carisbrook's water supply system.

Present Use:

Disused

DESCRIPTION:

Basically U-shaped, bluestone lined channel, some 2 metres wide and deep.

CONSERVATION GUIDELINES:

Keep intact.
Regular maintenance as necessary.
Regulate the immediate surroundings of the channel to ensure
 that is is not threatened.

- 3 -

Stone Lined Drains Cont.

Cost:

1896 £136/17<sup>3</sup>

#### £300<sup>3</sup>

1898 £1,000<sup>3</sup>

Work on forming and lining the natural watercourse to become Maryborough's main drain began with a fl,000 government grant, obtained largely by the ex-Mayor W.M. Page.<sup>2</sup> Completed by 1880, this fourteen feet wide drain was then extended through Princes Park at a width of twenty-one feet at a cost of fl,000 paid by the Borough Council.<sup>2</sup> In 1885 the Blackman's Lead drain junction was completed, followed by construction from the Majorca Road in 1888, the latter paid for by a Government grant and f200 from the Railways Department.<sup>2</sup> 1896 saw the drain extended to Brougham Street and completion to its present extent in 1898.<sup>3</sup>

A much earlier Maryborough drain was laid from the intersection of Nolan and High Streets to Alma Street. Construction was in ironbark timber.

#### DESCRIPTION:

These drains are constructed mostly in local sandstone with brick centre sections.

#### **BIBLIOGRAPHY:**

- Maryborough Field Naturalists Club, <u>Exploring Maryborough</u> <u>and District</u>, Maryborough Field Naturalists Club, Maryborough, 1988, p.30.
- Betty Osborn and Trenear Du Bourg, <u>Maryborough</u>, City of Maryborough, Maryborough p.287-288.
- 3. Ibid., pp.327-328.

#### CONSERVATION GUIDELINES:

Regular repairs as necessary.

Maryborough Heritage Study

- 2 -

#### Stone Lined Drains Cont.



#### CULTURAL SIGNIFICANCE:

The local sandstone, bluestone and brick lined drains that pass through the City are the natural creek beds lined to serve the town's stormwater needs. They are good examples of local public engineering works from the second half of the nineteenth century and illustrate the readily adaptive nature of Victorian settlers at that time. The drains are mostly open and the main one passes through Phillips Gardens, the Botanic Gardens. The two main drains join in Princes Park. Thus they are also landscape and garden elements, as well as components of some streetscapes. Evidently Maryborough gaol prisoners were used to quarry some of the stone.<sup>1</sup>

#### HISTORY:

Original and Continuing Use:


Main drains.

Original and Continuing Owner:

Borough of Maryborough then City of Maryborough

Contractor:

1896 J. Mouatt<sup>3</sup> the Mr. Rolfe<sup>3</sup>





EVANSFORD RESERVOIR AND CAST IRON SUPPLY MAIN TO THE SERVICE BASIN/SETTLING POND, TALBOT ROAD, EAST OF EVANSFORD.

CONSTRUCTED:

1882<sup>1</sup> MID 1883 LEAK<sup>1</sup> MID 1886 REPAIRS<sup>1</sup> MAIN INSTALLED IN 1882/1896 OR 1898<sup>1,2</sup> 20TH CENTURY OUTLET TOWER CONSTRUCTED

THEMES ILLUSTRATED BY THIS PLACE:

LOCAL GOVERNMENT AND THE GROWTH OF THE TOWN

PUBLIC BUILDING - VICTORIAN

DEGREE OF SIGNIFICANCE:


EXTENT OF SIGNIFICANCE:

LOCAL SIGNIFICANCE

ENTIRE RESERVOIR, TWO CAST IRON WATER SUPPLY MAINS, CONCRETE MIXING SITE/S MATURE ELM AND PINE TREE PLANTING AND SITE TO A RADIUS OF 30 METRES

**RECOMMENDATIONS:** 

LOCAL PLANNING PROTECTION



City of Maryborough Heritage Study

- 3 -

Evansford Reservoir, Etc. Cont.

constructed (q.v.).<sup>1</sup> Leaks were discovered in 1883 and 1886 (in 1993 the reservoir has at least one leak). Incrustation of the pipes during the 1890s led to supply problems and a Royal Commission recommended the installation of new nine (225 mm) and eight inch (200 mm) diameter pipes were laid into the service basin.<sup>2</sup> The mains were scraped and in 1898-1899 a new main was installed?

#### **DESCRIPTION:**

Rammed solid concrete reservoir wall, bluestone capped, stone spillway. Cast reinforced concrete outlet tower constructed this century. The excavated concrete mixing platform remains cut into the nearby bank and there is another much smaller excavation close by. Probably originally one Elm tree is now surrounded by numerous suckers and on the eastern bank near the dam wall are a number of mature pine trees; they were more extensive, but a number have been cut down.

#### **BIBLIOGRAPHY:**

- 1. Betty Osborn and Trenear DuBourg, Maryborough, City of Maryborough, 1985, pp.284-285. 2. Ibid., pp.324-325.

#### CONSERVATION GUIDELINES:

Keep intact. Regular maintenance as necessary.

